## **GMV Maritime Services**



### **GMV: A GLOBAL GEOSPATIAL ANALYTICS PARTNER**

#### FROM DATA PROCESSING TO ADDED-VALUE SERVICE PROVISION



technology

group



Headquarters in Spain (Madrid)













Private capital

Founded in 1984



**AEROSPACE** DIVISION

**KEY REFERENCES** 







**Security and Emergency** 

















Decision support and early warning Cloud Data Acquisition & Processing Geospatial Data Science AI Analytics



### **GMV: SECURITY EXPERIENCE**









#### SUPPORT TO EU EXTERNAL ACTIONS

- Overview/Detailed topo-information
- Identify belligerent actions
- Tracking exodus
- Contingency plans
- Evacuation & rapid reaction
- Post conflict recovery

#### INFRASTRUCTU-RE PROTECTION

- Civil critical infrastructure:pipeline airports, ports, industrial sites, depots, dams, roads...
- Critical geographic elements
- Digital maps
- MGCP GDB
- Strategic briefing reports

#### MARITIME SURVEILLANCE

- Vessel detection & categorization
- Law verification
- •Tracking large volumes of vessel position information
- Integrate EO+AIS
- Port monitoring
- Coastal crime
- Suspicious ship track
- •Oil spills
- NRT traffic control

#### LAND BORDER SURVEILLANCE

- Overview/Detailed topo-information
- Identify treaties transgressors
- Illegal human trafficking
- Illegal infrastructures
- Automatic intrusion detection

P (8)

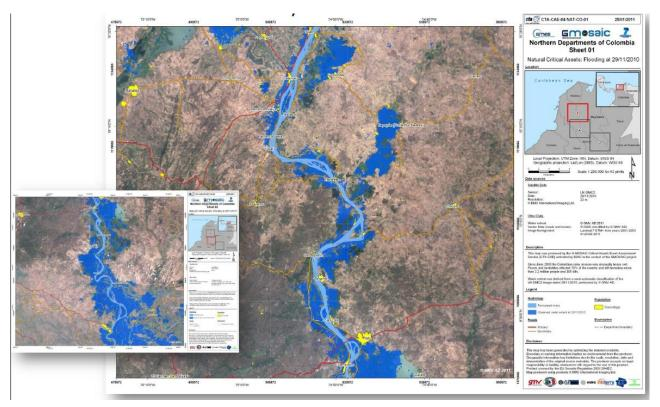
### **GMV: SECURITY EXPERIENCE: Support External Actions**

### Situational awareness



### **GMV: SECURITY EXPERIENCE: Infrastructure Protection**


### Pre- and post-event assessment





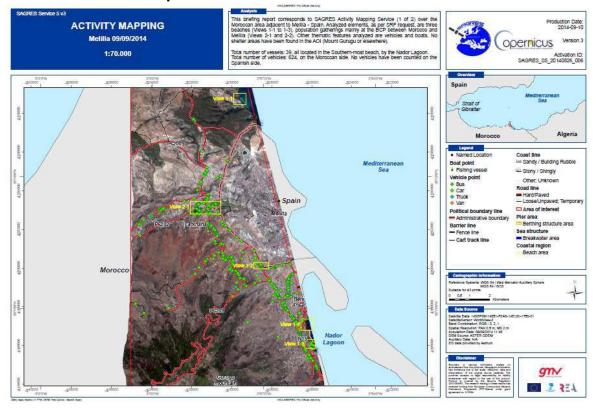
### **GMV: SECURITY EXPERIENCE: Maritime Surveillance**

Operational surveillance service with fusion of different data sources



### **GMV: SECURITY EXPERIENCE: Land border surveillance**

### Pre-frontier situational maps

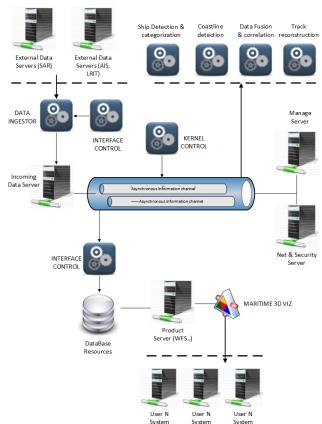


# **Eomarine: Marine Monitoring Service**



### SERVICE ORIENTED ARCHITECTURE (SOA)

- ✓ Decoupled modules
- Kernel with DB, management and security functions;
- ✓ Flexible visualization: GMV's solution (SOCRATES SO) or 3<sup>rd</sup> party visors;
- ✓ Automatic data input feeding.
- ✓ Compliant with OGC and EMSA standards
- Main services: Ship Detection, Ship Categorization, Oil Spill Detection and Segmentation, Marine Litter Detection





#### DATA ANALYSIS SERVICES UNDER THE AI PARADIGM


- Specific net configurations to deal with particular target characteristics
- Training stage in accordance to pre-build training dataset




# **Eomarine: AI-based Ship Detection**



**VESSEL DETECTION AND SEGMENTATION** 

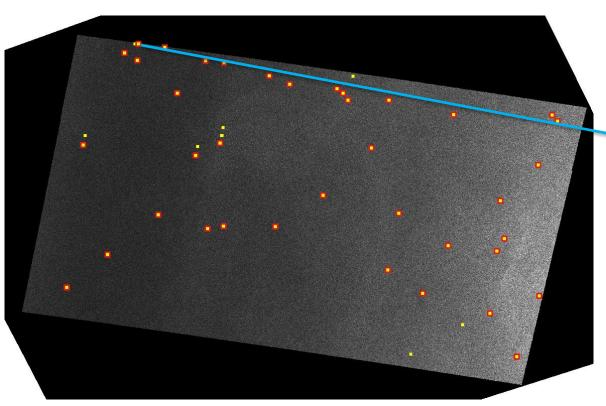





Metric for this image		
Vessel detected	0.98	
Intersection over Union(IoU)	0.94	

AI model directly and automatically segmentates the radar signature of ships with no support from operator


**VESSEL DETECTION AND SEGMENTATION** 





Cross-check over traditional methods: AI performs equal or better by adding automatic segmentation


VESSEL DETECTION AND SEGMENTATION



Eomarine: a monitoring platform for marine and

maritime services

**VESSEL DETECTION AND SEGMENTATION** 





High performance in busy areas with numerous artefacts. Probability of detection is larger than 95% (including small ships), while false alarm below 5%

#### **VESSEL DETECTION AND SEGMENTATION**

Metrics	Performance - Avg
Intersection over Union(IoU)	0.91
Hit Rate = TP/(TP + FN)	0.94
Critical Succes Index = TP/(TP+FN+FP)	0.93

Metrics obtained after processing 10 images with more than 1000 ships within.

**TP** → **Target Positive** 

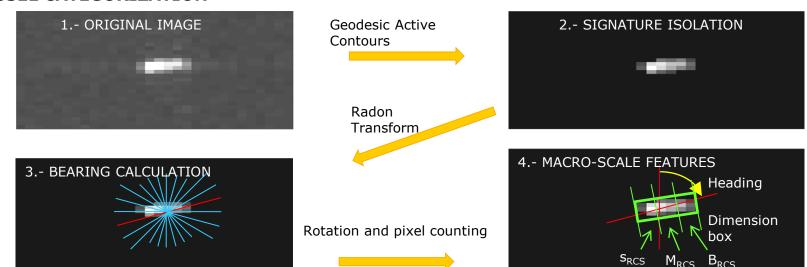
**FN** → **False Negative** 

FP → False Positive

# **Eomarine: AI-based Ship Categorization**



#### **VESSEL CATEGORIZATION**



5.- PARAMETRIZATION  $P=\{B_{RCS}, M_{RCS}, S_{RCS}, L, B\}$ 

6 .- FUZZY LOGIC BASED RULE APPLIANCE



# Eomarine: a monitoring platform for marine and maritime services Validation with AIS with 70% of success rate over

**VESSEL CATEGORIZATION** 

Validation with AIS with 70% of success rate over more tan 1000 ship detections

Fully automatic and working over a single channel SAR image

Based on categories with simulated signatures

Category SAR	Category AIS	Ship name AIS	Check
Coaster	Fast Ferry	Avemar dos	<b>V</b>
Oil Tanker	Container	MSC Levina	$\boxtimes$
Bulk	Bulk	Maersk Nagoya	$\square$
Goods Cargo	Oil Tanker	Hekabe	$\boxtimes$
Oil Tanker	Oil Tanker	Omega Theodore	
Gas Cargo	OilTanker	Jag Pratap	X
Bulk	Bulk	Stena Poseidon	



# **Eomarine: AI-based Oil Spill Detection**



#### **OIL SPILL DETECTION AND SEGMENTATION**











High performance in area isolation, spill detection and probability of false alarm, even for small spots.

High performance in processing times. Chain completely parallelized with GPUs and fully automatic with no support from operators

Areas larger than 150x150 km2 are processed at the order of minutes (nominally 5 min.)

**OIL SPILL DETECTION AND SEGMENTATION** 






Metric			
Area searched	$48167km^{2}$		
Oilspill area detected	$33km^2$		
Oilspill area Missed	I area Missed $4km^2$		
Intersection over Union(IoU)	0.88		



Eomarine: a monitoring platform for marine and

maritime services

**OIL SPILL DETECTION AND SEGMENTATION** 



**Detected leak from oilrig** 


Metric			
Area searched	$42500 \ km^2$		
Oilspill area detected	$16 \ km^2$		
Probable Spill	$4 \ km^2$		
Oilspill area Mis- identified	$0.2~km^2$		
Intersection over Union(IoU)	<b>≥</b> 0.95		

Oilspills, Niger delta ,

**OIL SPILL DETECTION AND SEGMENTATION** 



Sentinel-2 image



Detected oilspill by our model

Flow adapted to optical images with the same performance than the radar ones

## **Eomarine: AI-based Marine Litter Detection**



#### MARINE LITTER DETECTION AND SEGMENTATION



plastic fraction  $\approx 0.28$ 

Flow working on optical image by applying a minimization function over training data

Chain fully automatic and capable on providing plastic fraction index per each pixel (from 0 to 1)

Plastic type = Light Blue, PET and Plastic Float

Automatic removal of land mask by morphologically overlapping

#### MARINE LITTER DETECTION AND SEGMENTATION





Metric			
Type of Plastic	PET — water bottles		
Minimum plastic per pixel detected	20%		



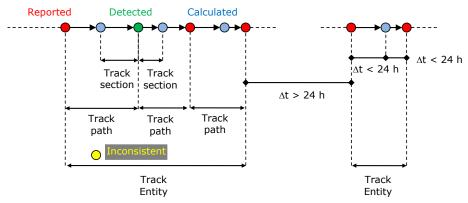
# **Eomarine: Data Fusion**

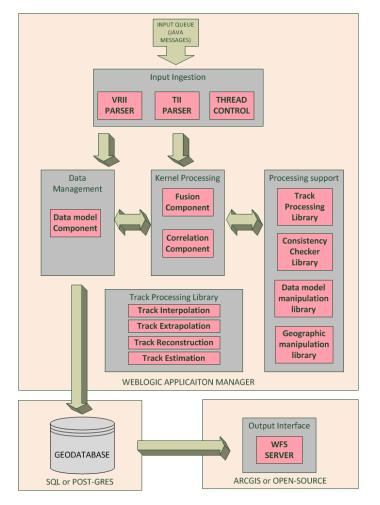


## **Eomarine: Data Fusion**

### Independent libraries available for specific features

- Target Correlation
- Consistency Checker
- Track reconstruction with constraint avoidance (coastline, corridor...)
- Track Interpolation
- Track Extrapolation

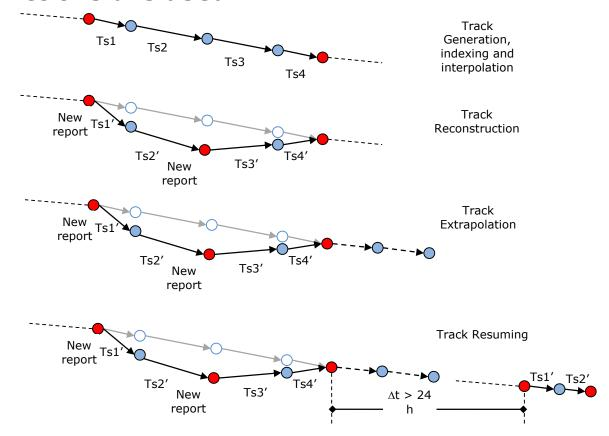






## **Eomarine: Data Fusion**

### Different functions are used



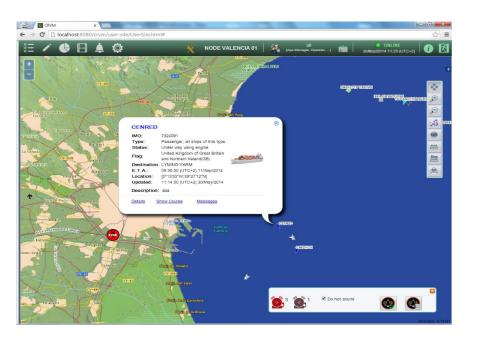


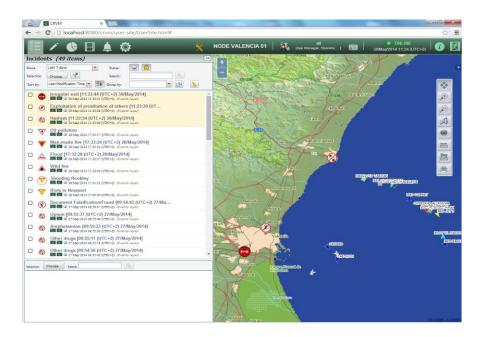
# **Eomarine: Visualization support**



## **Eomarine: SOCRATES OC**

## Integration of a complete HMI suite with advanced functionalities





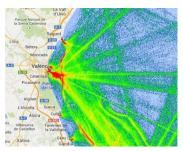


## **Eomarine: SOCRATES OC**

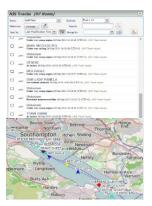
### Integration of a complete HMI suite with advanced functionalities



Rule-based alarms & Anomaly handling



Statistics



AIS track management



Historic queries



Alert handling



Mission replay



**ROADMAP** 

Train Ship Detection module with optical data to allow automatic integration of optical and radar data for more frequent scenario update

Extend the tests of oil spills and marine litter

Provision of an online service to get updates through web interface over user-defined spatial-temporal windows